

THE ROLE OF SURVEYORS AND SPATIAL

PROFESSIONALS IN SUSTAINABLE

DEVELOPMENT

SECURE LAND RIGHTS AND SMART CITIES



Prof Chryssy Potsiou
FIG President
UN ECE WPLA Bureau member

National Technical University of Athens School of Rural and Surveying Engineering, Greece chryssy.potsiou@gmail.com

Secure Land Rights and Smart Cities

Making It Work for Sustainable Development
UN-GGIM Academic Network Forum, UN New York, 31 July 2017

Geospatial Transformation of the World

Objectives:

- the 2030 Sustainable Development Agenda &
- the Advancement of our Profession

FIG collaboration with:

- International Organizations (UN agencies & WB)
- Collaboration at Regional level
- Collaboration with our members at local level-visits-events

We, FIG Council, Commissions, Task Forces, Networks, are a link amongst the land surveyors & other various geospatial professionals, governments & International Organizations



International Federation of Surveyors Fédération Internationale des Géomètres Internationale Vereinigung der Vermessungsingenieure









ANNUAL REVIEW

"Ensuring the Rapid Response to Change, Ensuring the Surveyor of Tomorrow"

Increase the value of geospatial data, systems and land tools for all


Our mission:

To deliver more benefit, more transparency, more safety, more environmental quality, more growth, more fairness, more education, more gender equality, and more efficiency in governance of urban and rural areas.

This is our contribution to the dream of a future intelligent city and a sustainable management of natural resources.

To contribute in eradicating poverty, addressing climate change and building peaceful, inclusive societies by 2030.


The Sustainable Development Goals Report 2017



Location information changed people's perception

- > The geospatial transformation of the society supports
 - > transportation
 - ➤ property markets, access to credit mechanisms, fair taxation
 - > construction, city modeling, monitoring

 - ➤ agriculture & water management,
 - > security, justice, good governance
 - >...
 - we cannot measure or monitor sustainability and growth without the intelligent use of evidence-based geospatial data
 - > Technology helps us to "create-uncover" the "missing information", identify weaknesses, reduce inequalities...





Location information within the Big Data world

- Enhances productivity,
- Reduces costs,
- Enables GDP growth.
- A country's **geo-maturity can now be measured** (WB standard: Lawrence, Kelm, 2017)































image, map co-ordinates, or an address













From a "spatially enabled" society to a "spatially mature" society

From the need for providing

- > reliable,
- > evidence-based,
- open or low cost data

for decision-making, toward

- massive creation & consumption of data (structured/not)
- > extended use of affordable smart devices
- increasingly high downloading speeds
- the Internet of Things (IoT)
- cognitive computing for all to improve human decisionmaking
- the provision of personalized information
- > the Internet of Me





Professional aim: to increase our skills

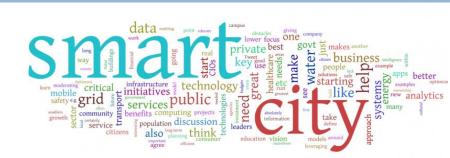
- Combine authoritative and non-authoritative data
- > FFP infrastructures & tools
- Interpret & process data; inform once and use it several times, for several purposes
- Increase the "usability" of data, systems and tools, (among professionals & communities & especially the young)
- Establish a mechanism for a consistent and repeatable update of information to compare & monitor the "geospatial maturity" of our society: our ability to retrieve the right information and use it to optimize activities required to achieve the SDGs.



Sustainability & Smart Cities

How is the term "smart city" currently defined?

Technology & engineering solutions



but sustainability requires policy decisions by governments relating to reforms, such as:

- □ Financing & economic development including private investment (PPP) (security of land rights, formalization of property markets)
- Infrastructure provision in anticipation of urban growth (permissive planning/zoning, land registration, land consolidation, land expropriation, valuation, ...)
- Adequate/affordable housing & transportation (NSDIs, property market data, standards & land tools & reforms)
- □ Energy saving, renewable energy (planning, standards,..)
- Access to job opportunities for low & moderate income workers (geospatial data, reliable statistics,...)


The contribution of our profession: LA & LM

Governments around the world do not always have a clear picture of their capacity to provide coordination across sectors, or have a sufficiently integrated approach to land administration & management (for example spatial planning, land use, property valuation/taxation, development permitting, housing issues) to optimize the activities required to achieve the SDGs.



http://www.fig.net/resources/publications/index.asp









- > EDUCATION,
- PROFESSIONAL DEVELOPMENT,
- > LOCATION,
- SPATIAL INFORMATION MANAGEMENT
- RECOGNITION, REGISTRATION & VALUATION OF PROPERTY RIGHTS
- LAND USE AND PLANNING
- CONSTRUCTION CONTROL & MANAGEMENT

FIG is Building the Future: IoT & more

Overlying & controlling these aggressive policies in the smart/sustainable city movement is the Internet of Thinks: the digital interconnectivity of traffic, parking, transportation, waste management, street lighting, utilities, noise control, housing, emergency service, healthcare, education, security, and all the other myriad of civic activities.



- 3d city modelling & 3d Cadaster & Cadaster 4.0: the daily collection of such data from strategically placed sensors must be understood in their geospatial dimension & translated into useable information for urban agencies
- The potential of **Blockchain technology** for property market security
- Crowdsourcing & surveying (its benefits & limitations)
- □ The "fitness for purpose" issue in land tools (fast, affordable, reliable)
- Development of indicators & standards





